

Planning Committee A

To be held on Thursday 9th June 2022 at 4:30pm

21/02573/FULM – Development Site Hospital Fields Road and Ordnance Lane, York

Demolition of existing buildings, alterations to 'The Married Quarters Building', and erection of new buildings to provide no.85 residential dwellings (Use Class C3), 457sqm of commercial / business floorspace (Use Class E) and 152sqm of community floorspace (Use Class F1/F2) with associated ancillary development



Fulford Road boundary wall & frontage building (1)





Fulford Road boundary wall & frontage building (2)





Ordnance Lane buildings proposed for demolition





Married Quarters (2-storey extension to be demolished)





Views into the site and of Ambrose Street from the South





Warehouse on south side of the site





Offices/Nursery/Gym within buildings to south of the site






Wenlock Terrace





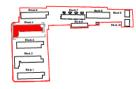
Alleyway to West of site





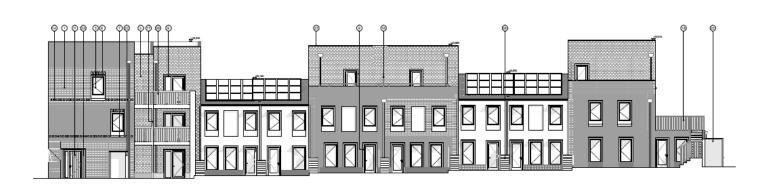
Proposed Site Plan

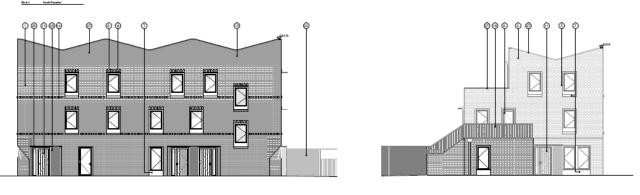




Blocks 1-4 Typical Elevations









City of York Council Planning Committe<u>e A Meeting</u> - 9th June 2022

Anat Mal Driv sm Traka And Durban Pohlo Resource Anatomic Control (Control (Contro) (Con

in: Capping in ber Gale in ber Door in ber Clad

MATERIAL KEY

nium Meah and Drick Dille Stor nium Meah and Drick Din Store



HEALTH, SAFETY AND DWIRONMONTLINFORMATION BOX Notes: The drawing is to be and in conjunction with the fait regime produced for behavior. In the hand widely plan. The based noise are in addition to normal based and risks body to a compared control control based on the hand of which body to a compared control control control control based on the transmission.

NOT FOR CONSTRUCTION DO NOT SCALE FROM THIS DRAWING At newsratch give as indexities, not administrate order that the the automatic marketistic affection constraint. At least activation of the

INGTITLE: 288C | Ordnance Lane

Block 4 Elevations

PROJECT	
Ordnance Lane	
CLIENT	DATE:
HDP - City of York Council	01/11/20/21
DRAWING STATUS:	SCALE
PLANNING 17	1:100 @A1
Project: SiteNo.	1:100 @ A1 Revision

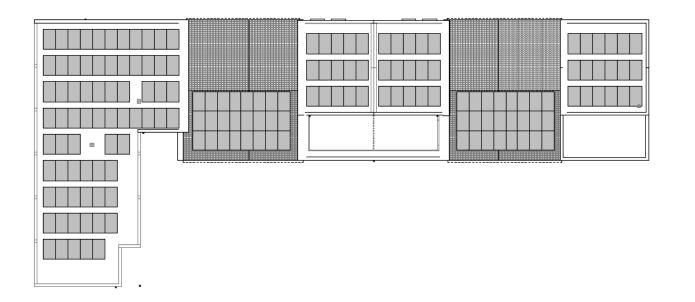
Blocks 1-4 Typical Floor Plan Ground and First Floor



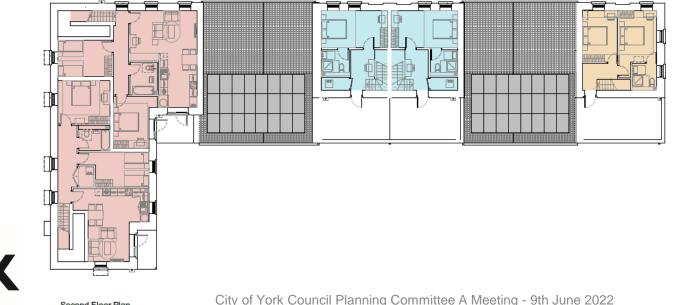
Blocks 1-4 Typical Floor Plan Second Floor and Roof Plan

CITY OF

COUNCIL



Roof Plan





90	4 t10 1	0 1 2 3 4 Sm
Revision	issued.	issue Title
P1	01112021	Planning

MIKHAIL RICHES	15 - 39 Windoor Street London N1 RQG +44 pipo 7008 1505 mik haliridea.com
-------------------	--

HEALTH, SA	FETY AND ENVIRONMENTAL INFORMATION BOX
	Note: This drawing is to be easi in conjunction with the fake register produced for indusion in the health and safely plan. The hearest modes are in addition to normal hearneds and risks faced by a competent contractive them dealing with the type of works detailed on the drawing.

NOT FOR CONSTRUCTION DO NOT SCALE FROM THIS DRAWING

AWINGTITLE 288C | Ordnance Lan Block 4 GA Plans 2F &

Roof Plan	
PROJECT	
Ordnance Lane	
CLIENT	DATE:
HDP - City of York Council	04/11/20/21
DRAWING STATUS:	SCALE

(00) 108

Project:

288C C

100 @ A!

Revision

P1

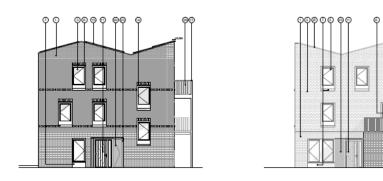
City of York Council Planning Committee A Meeting - 9th June 2022



Block 5 Proposed Elevations









City of York Council Planning Committee A Meeting - 9th June 2022

60

	RIAL KEY	
MAILE	MAL KEY	
		h Flush and Brushed Pointing
	ander	
	ightweight, Hung ad MultiBrick Pli	
	Autoin lum windo	
	ioler Sheding	-
2 0	re-cest concerte L	IntelWindow CII
	land Composite	
		Door with aidelight
10. 5	olid Composite D	bor bor with Sidelight
		oor with 5 das gnt iutters/Downpip es
	lack PanTiles	eran comppa
	econative Bridger	ork
	teoreted Photow	
	inbe Balustade	
	teel Ferne Belcor	
		tal Mash Garden Rencing
	imber Garden Ga	ta haat Classical & Postal Box
		n est brachidar a Postar Box banded Aluminium Mesh and BrickBike Sto
		panded Alumini um Meih and BrickBin Stor
		pended Aluminium Meeh and Brick Ront Po
	kinting Bridswork	
	rick Plinth	
	étal Balustrade	
	inc Capping Imber Gate	
	imber Goor	
	mber Cadding	
		ber Seeh Window
22. 5	incure Vented Ma	th Coor
	increased Bridge or	
	lata Roof Claddin	
	b wder Costed M	
	erforated Matal D	
	labad Alumi nium Imbar Watar Dutt	Door with ArVent
		pen ded Aluminium Meeh Screen

Revision Charge ID

92	ala 1:100 1	6	4	2	5	4	ŝm
Revision	in and			is a	ane Title		
14	01112021				Panning		
P2	00032022			Plant	ng - Rev	iti on	

6407 SB 800 806 156 8.000

HEALTH, SAFETY AND DWIRONMENTAL INFORMATION BOX			
⚠	Noise: This drawing is to be easi in conjunction with the data register produced for inclusion is the health and safely plan. The hearder house are in addition to normal heards and risks fixed by a competent contractive when dealing with the type of works debied on the drawing.		

NOT FOR CONSTRUCTION DO NOT SCALE FROM THIS DRAWING All newsreams by was indicated, co the dimensions much to detrimined prior to be producer manufacture of stage compared. A file to pack at determined biddenie dimension giver and them emerged on the to be import to antibacture biddenie dimension giver and them emerged on the to be import to antibacture

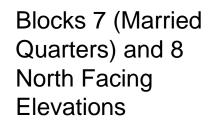
.

288C | Ordnance Lane

Block 5 Elevations

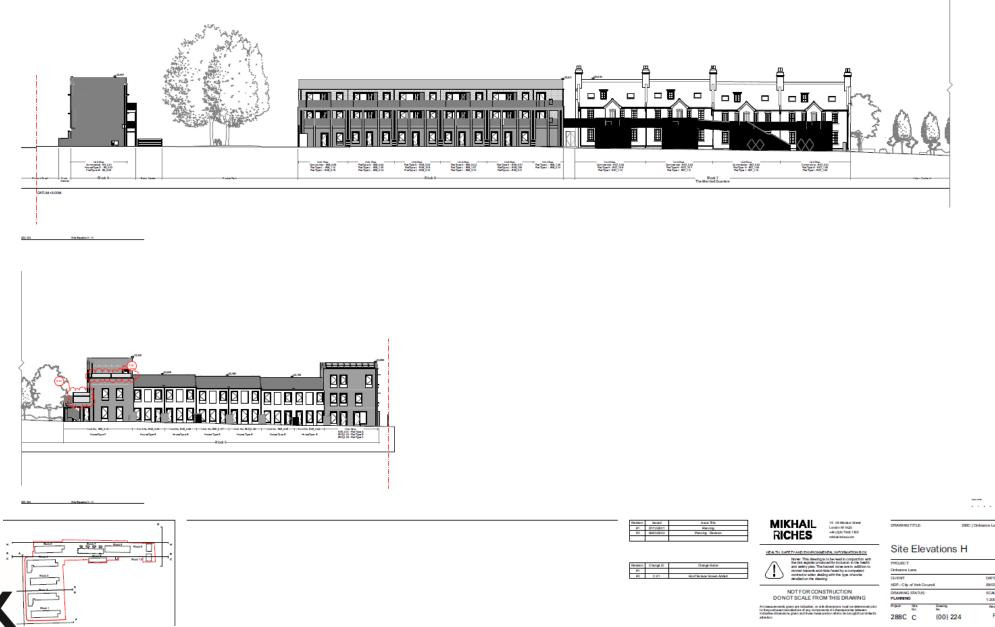
RAWINGTITLE

PROJEC T		
Ordnance Lane		
CLIENT		DATE:
HDP - City of York Counci		09/03/2022
DRAWING STATUS:		SCALE
PLANNING		1:100 @A1
Project: Sile 5	Drawing No.	Revision
288C C	(00) 205	P2



CITY OF

COUNCIL



16

DATE: 09/03/2022

5CALE 1:200 @ A1

Revision

P2



Block 9 Elevations







Ø

Ê

111

بممممم

ч

City of York Council Planning Committee A Meeting - 9th June 2022

Powder Coals Poster Coals Estating Bricks Brick Pitrth Netal Bakatra Zinc Capping Timber Coals Timber Door Timber Claddin Could a Glaza

MATERIAL KEY

Red Hulli Drick with Flush and Brushed Pointing Rander Lightwright, Hung Clay Tile Rad Hulli Drick Flinh Aluminum window Solar Zhating

Penalition Instead

oveler Coaled News News News Index Gasten Gale Performate News Glackford & Postal Rox Powder Coaled Expanded Akaniskan Nesh and Trick Bits Sizes Powder Coaled Expanded Akaniskan Nesh and Shick Ford Porch

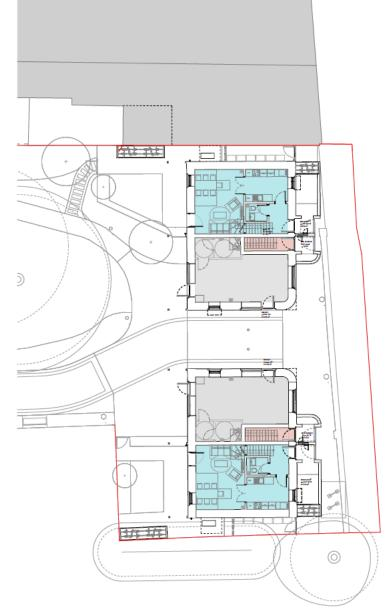
MIKHAIL RICHES

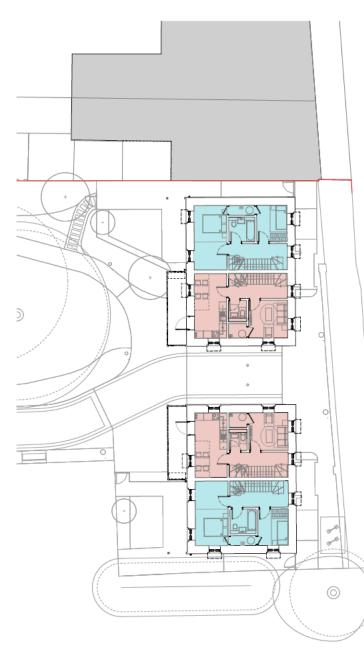
HEALTH, SAFETY AND DWA INTRU INFORMATION IN


NOT FOR CONSTRUCTION DO NOT SCALE FROM THIS DRAW

PR CUBCT:	
Ordnance Lane	
CLIENT	DATE:
HDP - City of York Council	04/11/2021
DRAWING STATUS:	SCALE
PLANNING	1:100 @A1
Project: Site Drawing NoNo.	Resiston
288С с 1/(00) 209	P1

Blocks 9 and 10 Layout and Floor Plans







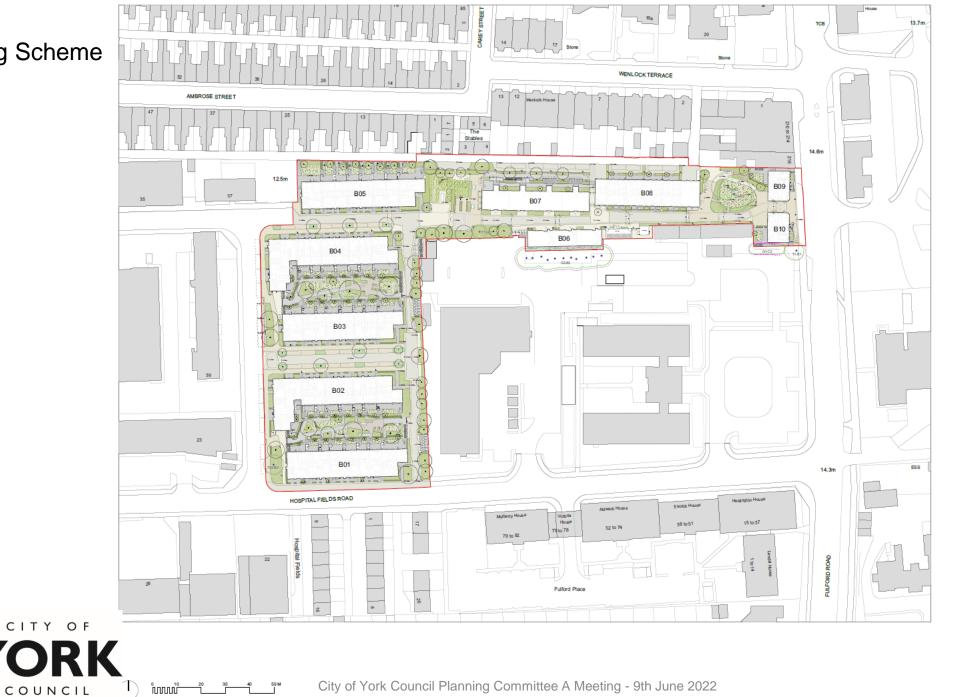
Block 9 & 10 GA Pl GF & 1F	ans
PROJECT	
Ordnance Lane	
CLIENT	DATE:
HDP - City of York Council	04/11/202
DRAWING STATUS:	SCALE
PLANNING	1:100 @
Project: Site Drawing No. No.	Revision
288C <u>(00)</u> 116	P1

COUNCIL Ground Floor Plan

CITY OF

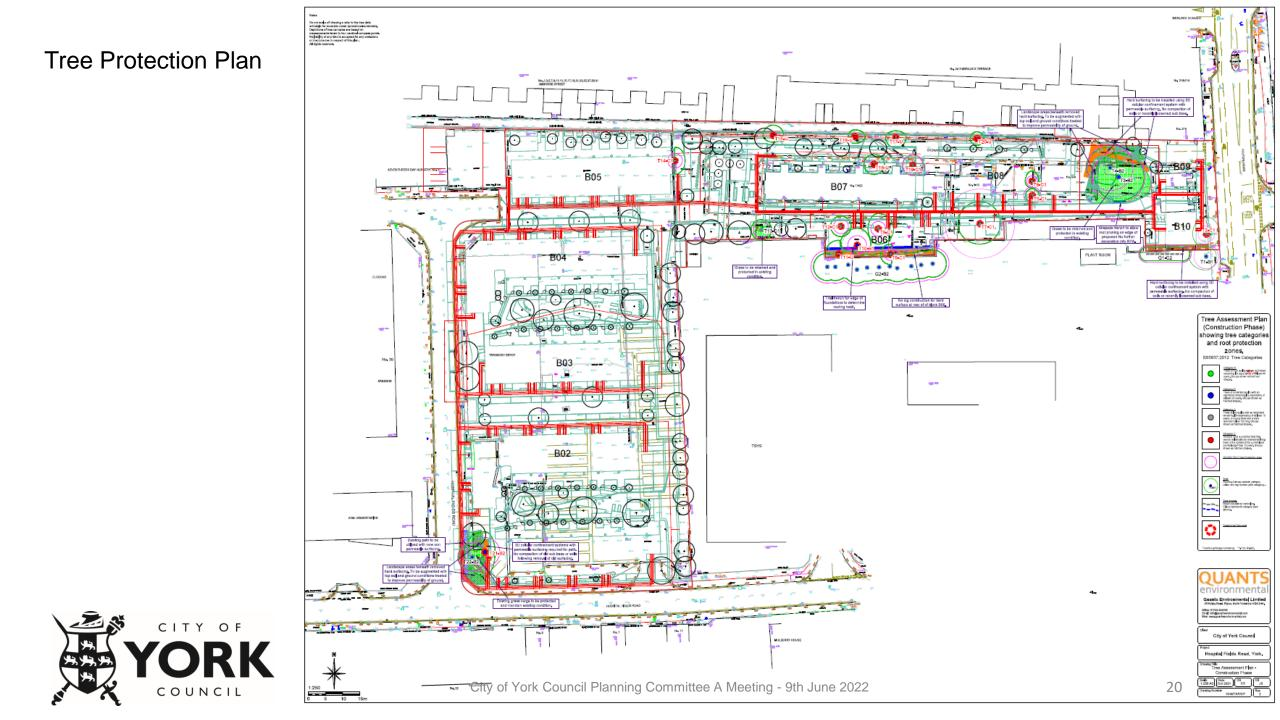
City of York Council Planning Committee A First Floor Plan 9th June 2022

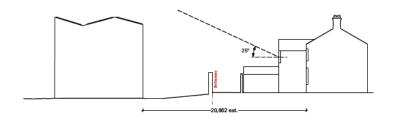
Landscaping Scheme

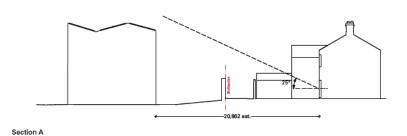


Kay Development Bounder Hard Landscape (To be mad in conjun T1 - Proposed Tamacing and cycle access areas T2 - Proceed Concrete Block Park T3 - Proceed Concrete Flag Paving T0 - Proceed Acc Paving (on) T8 - Proposed Cor (Impermedia fage T9 - Proposed Concrete Block Paving (Impermedia paviount) in fontprivate Impe So t Land acape Retained Texas Category A
Category A
Category B
Category C
B5 54373012 Root Pic
Proposed Texes
Proposed Texes Proposed Structured Shaub /Personial Plantin Proposed Milard Shaub /Perental Planting Proposed SuES Planting Proposed Meedow Planting Proposed Amerity Grass Furniture and Elsture Proposed Timber Feecing (1.8-2m height) Proposed Timber Fencing with BrickBase (Im height) Proposed T Proposed Low Wire Mesh Fe Proposed Tail Wire Fencing (o Proposed Biolant Proposed Fland Timber Wall Top Seating on Concrete / Brick Base Proposed Timber Cube Seets Rigg. Proposed Raised Planting Beda Proposed Water Rill in Communa Proposed Feature Drainage Channel Cover Report Proposed Paving Slab Stepping Stores Proposed Large Logs Proposed Communal Din Store Proposed Communal Dike Stonge Proposed Cycle Stand (Public) Proposed Cycle Storage (Private) THE Proposed Air Source Heat Pump (ASHP) Frepored Waterbut Proposed Landlord Suppl Lighting Fature (To be mad in corp. and preliminates) Proposed Robust Boll and Lighting Proposed Pole Top Light on 3m Column Proposed StreetLight on 6m Column 04-12-2020 CD

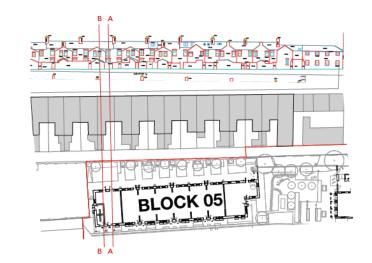




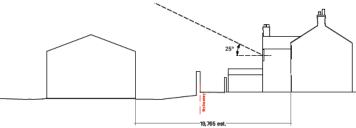




Section B

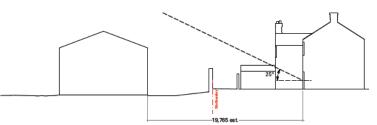


Sections to Ambrose Street - Impact Study

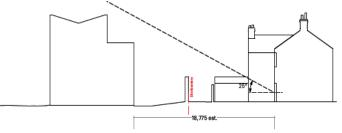




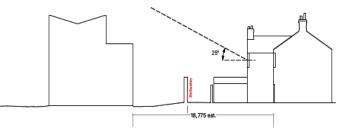
Section A



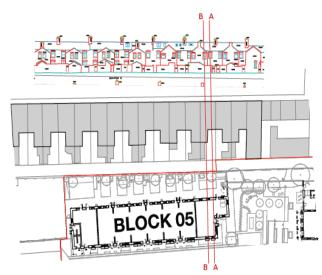
7



Section B



Section A







ΒÀ